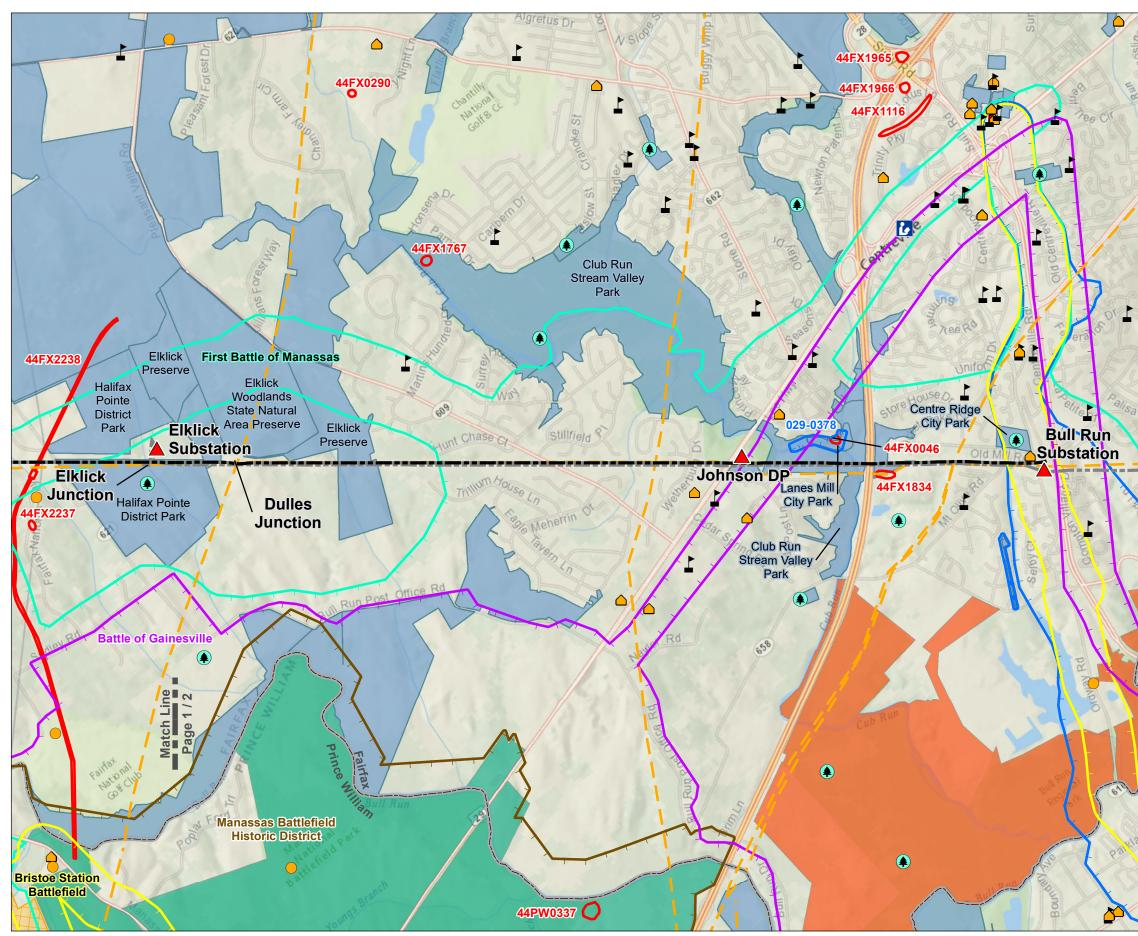
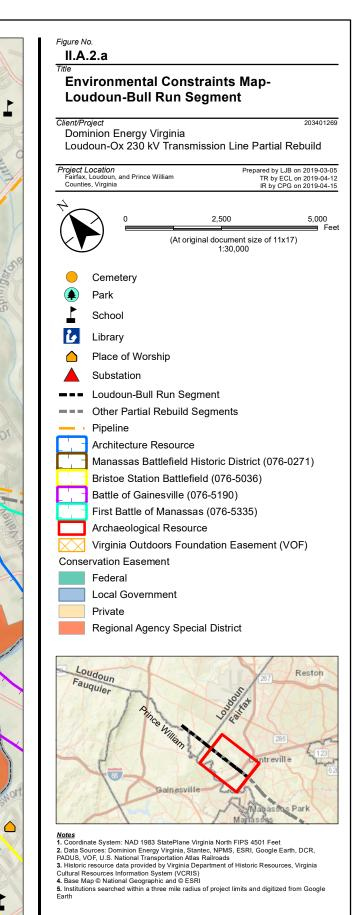


Page 01 of 02

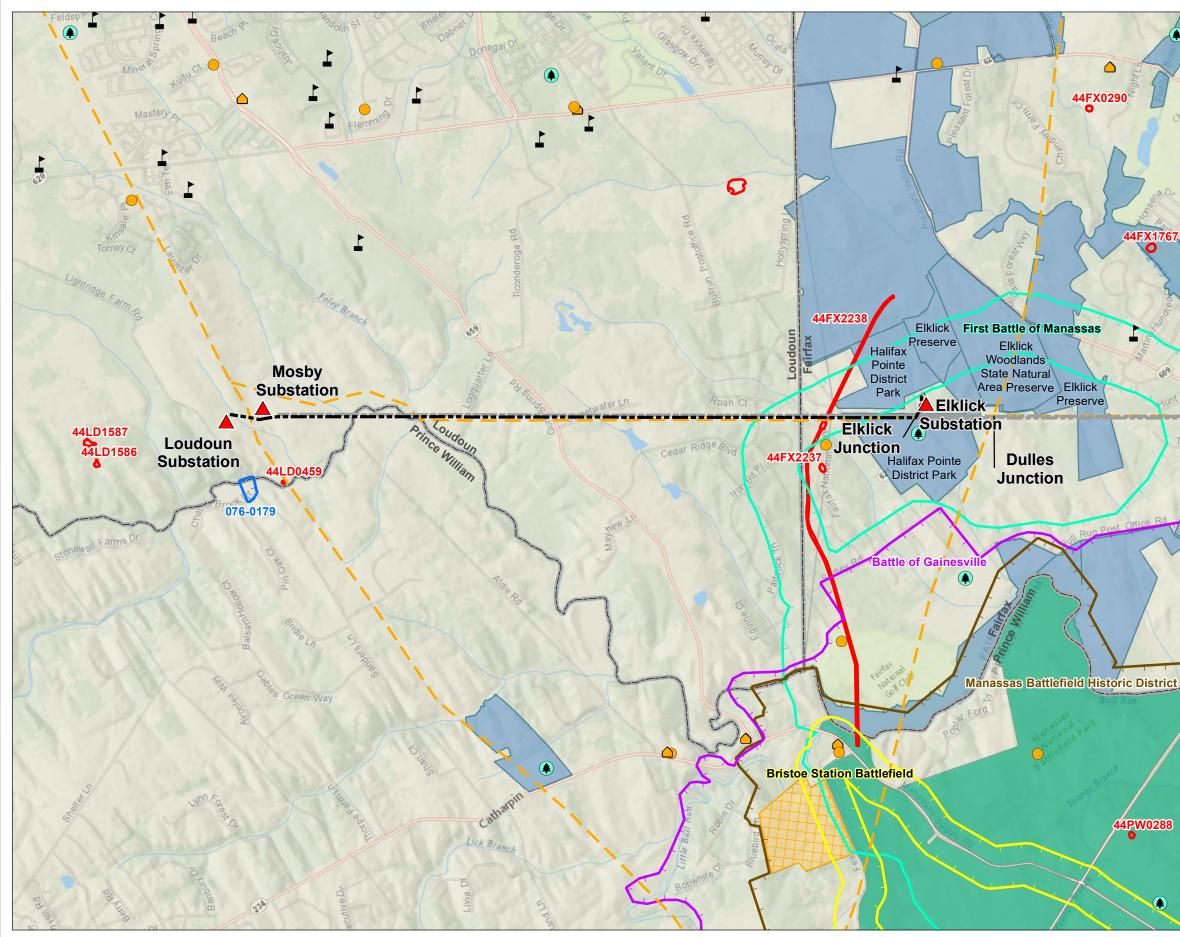


Disclaimer: This document has been prepared based on information provided by others as cited in the Notes section. Stantec has not verified the accuracy and/or completeness of this information and shall not be responsibility for data supplied in electronic format, and the recipient accepts full responsibility for verifying the accuracy and/or completeness of the data.

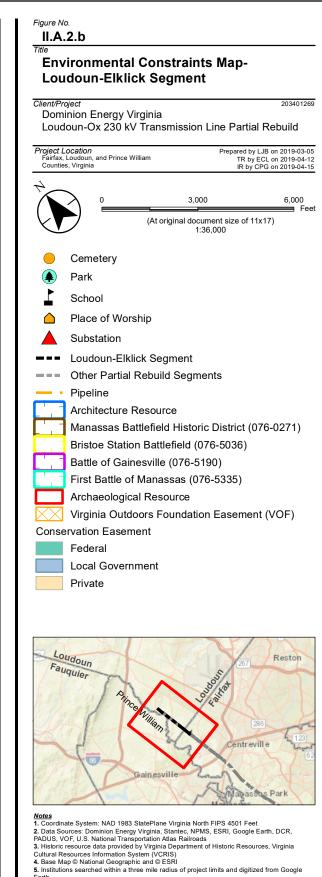




Page 02 of 02

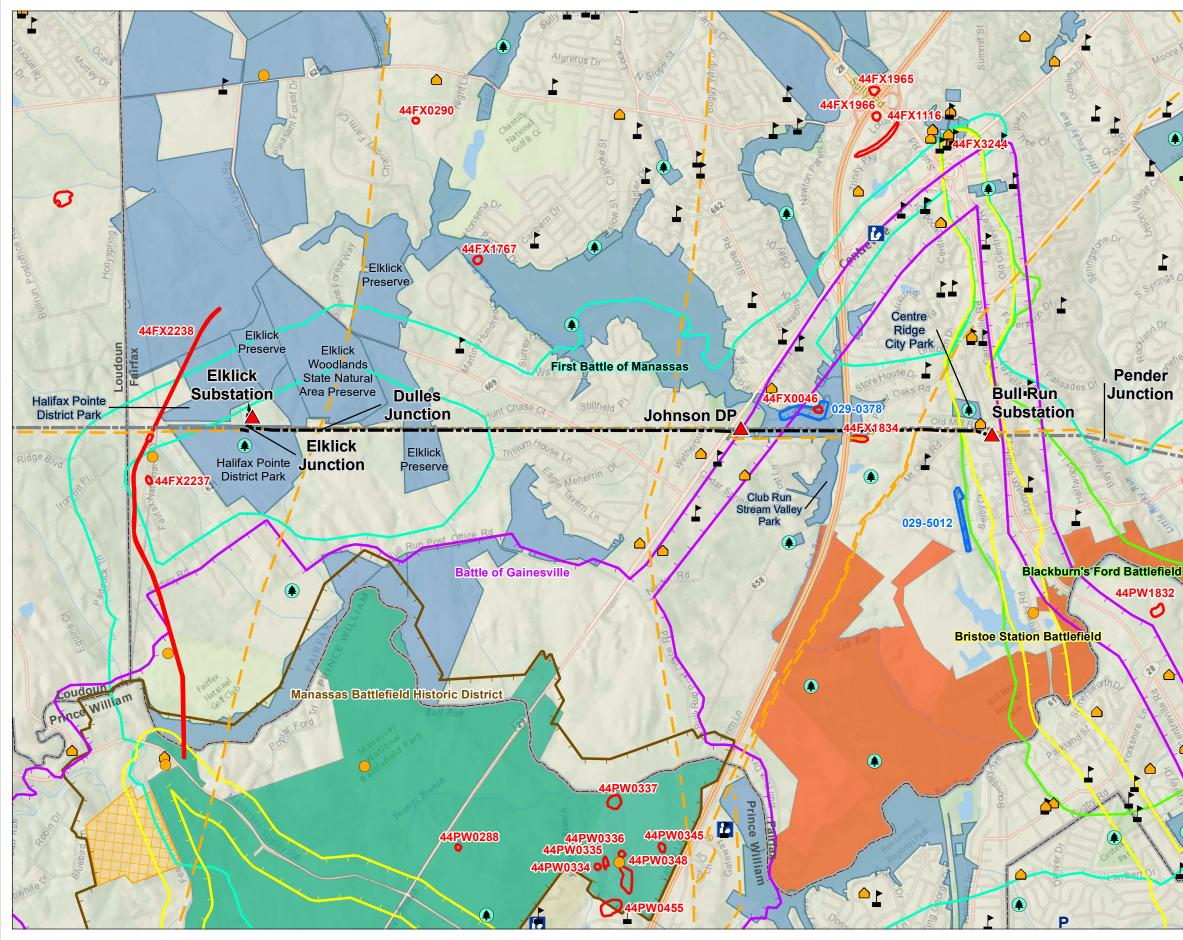


Disclaimer: This document has been prepared based on information provided by others as cited in the Notes section. Stantec has not verified the accuracy and/or completeness of this information and shall not be responsibility for varifying the accuracy and/or completeness of the data.

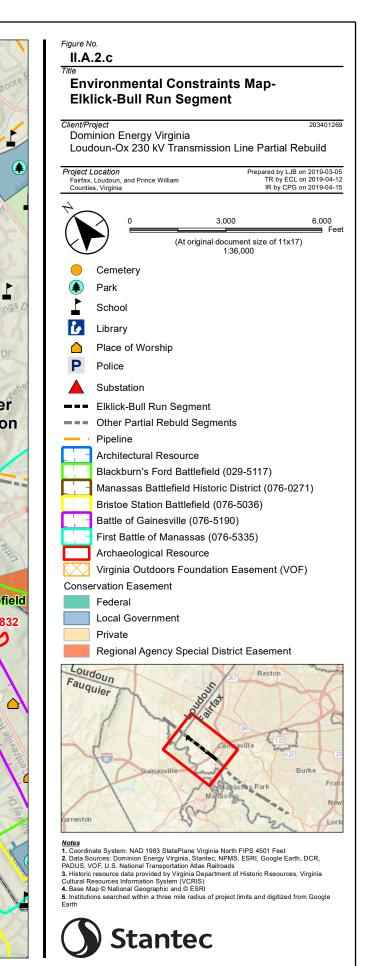


603



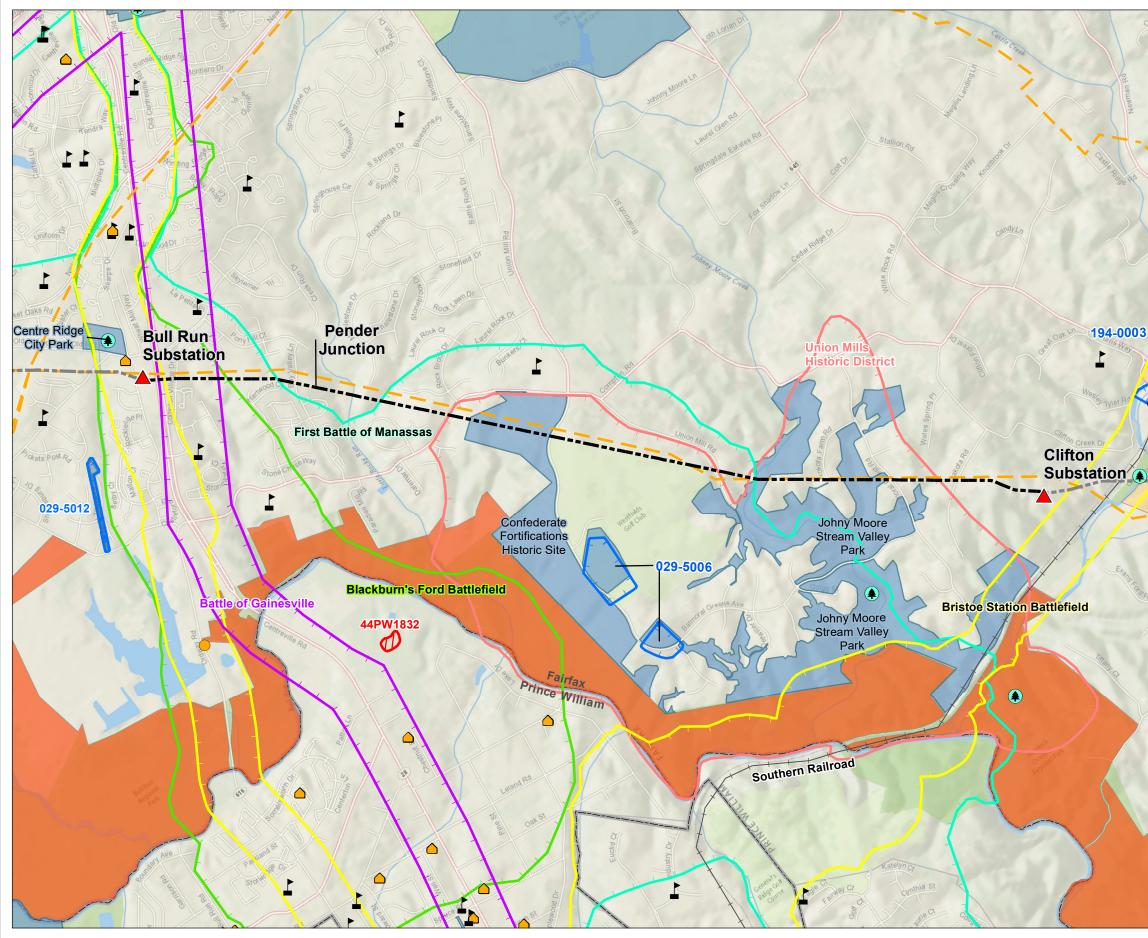


Disclaimer: This document has been prepared based on information provided by others as cited in the Notes section. Stantec has not verified the accuracy and/or completeness of this information and shall not be responsibility for data supplied in electronic format, and the recipient accepts full responsibility for verifying the accuracy and/or completeness of the data.

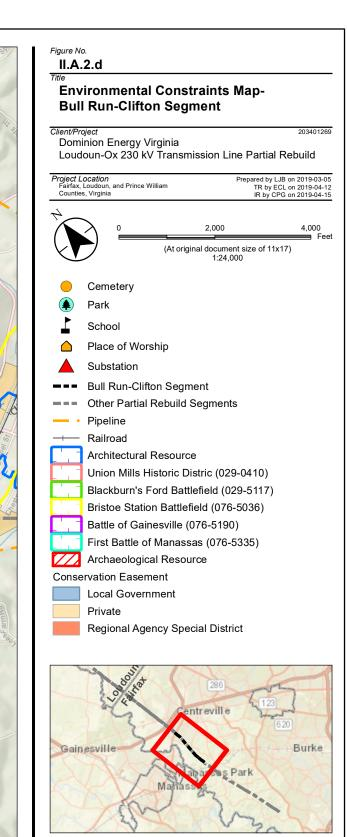


0

28

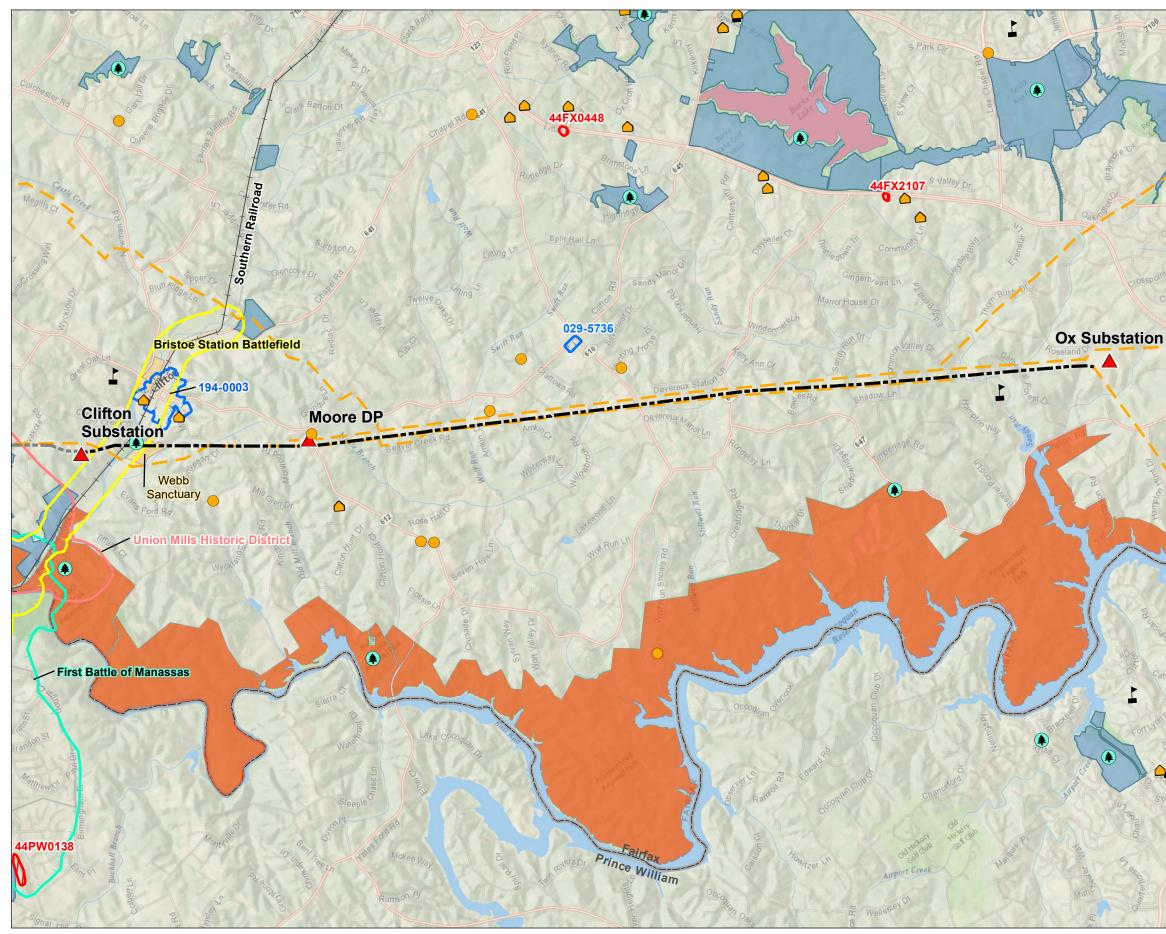


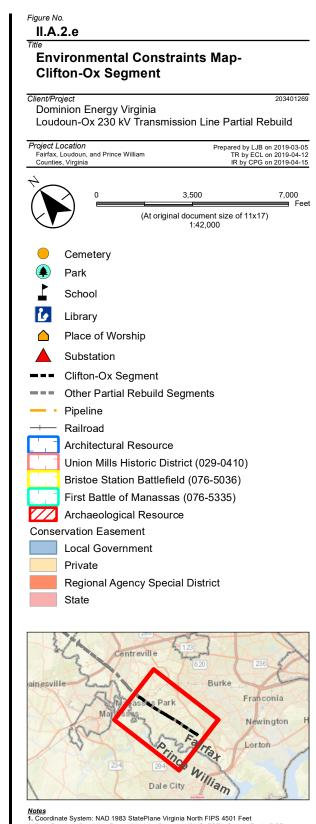
U:\203401269\03_data\gis_cad\gis\01269_p_iia2_bc.mxd Revised: 2019-07-17	By: Iberryn
:\203401269\03_data\gis_cad\gis\01269_p_iia2_bc.mx	evised: 2019-07-1
	203401269\03_data\gis_cad\gis\01269_p_iia2_bc.mx



Notes 1. Coordinate System: NAD 1983 StatePlane Virginia North FIPS 4501 Feet Coordinate System: NAD 1983 StatePlane Virginia North FIPS 4501 Feet
 Data Souces: Dominion Energy Virginia, Stantec, NPMS, ESRI, Google Earth, DCR, PADUS, VOF, U.S. National Transportation Atlas Railroads
 Historic resource data provided by Virginia Department of Historic Resources, Virginia Cultural Resources Information System (VCRIS)
 Background: Base Mage National Geographic and © ESRI
 Institutions searched within a three mile radius of project limits and digitized from Google Current State S







 Notes

 1. Coordinate System: NAD 1983 StatePlane Virginia North FIPS 4501 Feet

 2. Data Sources: Dominion Energy Virginia, Stantec, NPMS, ESRI, Google Earth, DCR, PADUS, VOF, U:S. National Transportation Atlas Railroads

 3. Historic resource data provided by Virginia Department of Historic Resources, Virginia Cultural Resources Information System (VCRIS)

 4. Base Map © National Geographic and © ESRI

 5. Institutions searched within a three mile radius of project limits and digitized from Google Earth

